MAYFIELD PHASE ONE COMMITTEE

Supporting Information February 2020












EXISTING SITE



Aerial of the existing Mayfield site




Inside the existing Depot



On the platform of The Depot 5



Baring Street 6

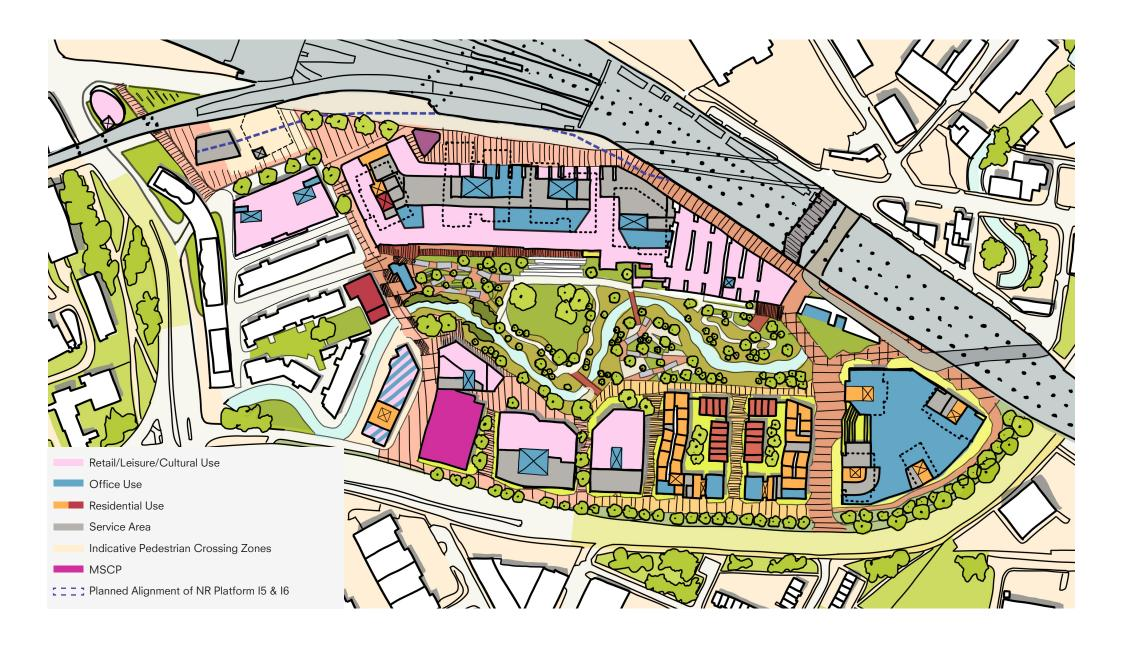


Looking towards the Ticket Hall

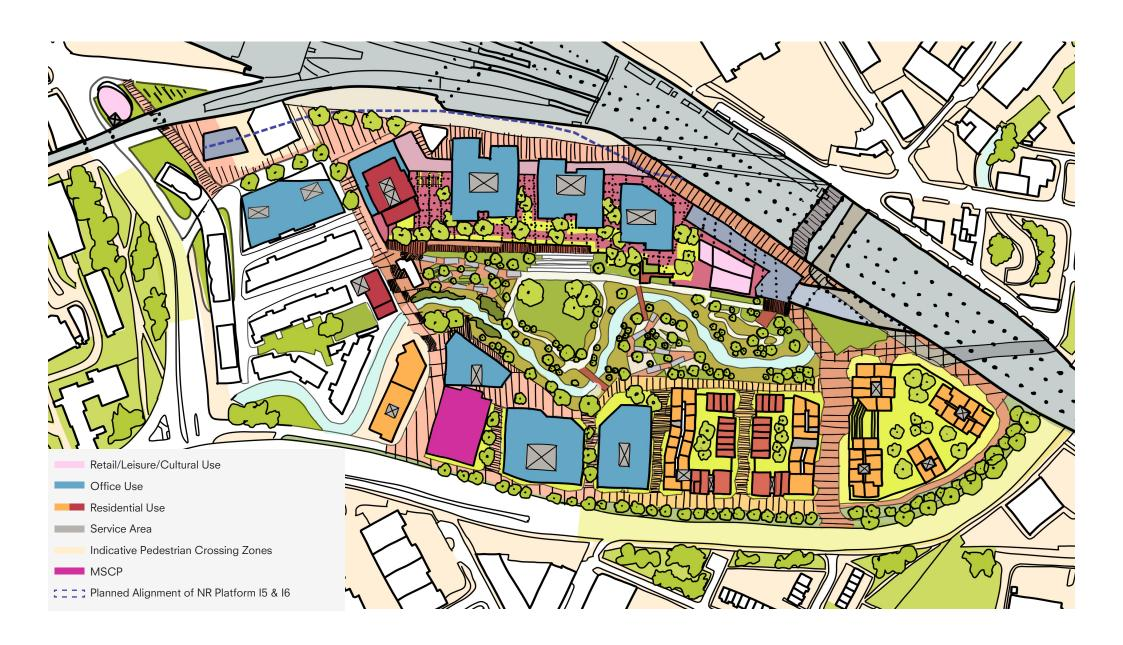
PROPOSED SITE



Illustrative diagram showing Mayfield SRF Phase 1 boundary and included applications



Illustrative masterplan - ground level



11

Illustrative masterplan - typical upper level



Illustration of Mayfield Park from Hoyle Street



Illustration of Mayfield Park from The Gatehouse on Baring Street



Artist's render of Baring Street Office 2 (left) and Baring Street Office 1 (right)



Baring Street Office 2 with the MSCP and Baring Street Office 1 to the right



The ground level of Baring Street Office 1







